

Fisheries in EMS Habitats Regulations Assessment for Amber and Green risk categories

European Marine Site: Plymouth Sound & Estuaries

Fishing activities assessed: Static – pots/traps

Gear/feature interactions assessed:

D&S IFCA Interaction ID	Fishing Activity	Sub-feature(s)/ Supporting Habitat(s)/ Annex I Species		
HRA_UK0013111_K23		Intertidal mud		
HRA_UK0013111_L23	Fishtraps	Intertidal sand & muddy sand		
HRA_UK0013111_P23	гізініара	Intertidal mixed sediments		
HRA_UK0013111_AR23		Intertidal coarse sediment		
HRA_UK9010141_AO23		Avocet		
HRA_UK9010141_AO23		Little egret		
HRA_UK9010141_AT23	Eightrope	Water column		
HRA_UK9010141_K23	Fishtraps	Intertidal mud		
HRA_UK9010141_L23		Intertidal sand & muddy sand		
HRA_UK9010141_P23		Intertidal mixed sediments		

(V.4 Updated June 2020)

Contents

1. Introduction	3
1.1 Need for an HRA assessment	3
1.2 Documents reviewed to inform this assessment	3
2. Information about the EMS	5
2.1 Overview and qualifying features	5
2.2 Conservation Objectives	
3. Interest feature(s) of the EMS categorised as 'red' risk and overview of management	
measure(s) (if applicable)	7
4. Information about the fishing activities within the site	7
4.1 Management of the Live Wrasse Pot Fishery	8
4.2 Initial Management Review Process (2017-2018)	9
4.3 Further Live Wrasse Pot Fishery Management Review Processes (2018 – 2020)	9
5. Test for Likely Significant Effect (LSE)	12
5.1 Table 1: Assessment of LSE	
6. Appropriate Assessment	
6.1 Potential risks to features	
7. Conclusion	14
8. In-combination Assessment	14
8.1 Other Fishing Activities	14
8.2 Other Activities	15
9. Summary of consultation with Natural England	16
10. Integrity test	
Annex 1: Reference list	
Annex 2: Natural England's consultation advice	19
Annex 3: Site Map	
Annex 4: Fishing activity maps	24
Annex 5: Mobile Fishing Permit Byelaw map	
Annex 6: Pressures Audit Trail	
Annex 7: Three Year Comprehensive Review of the Live Wrasse Fishery in Devon and Sever	
IFCA's District	34
Annex 8: Paper provided to D&S IFCA's Byelaw and Permitting Sub-Committee, addressing	
concerns raised in the 2020 consultation on Amendments to the Permit Conditions to Manage	
Live Wrasse Pot Fishery	35

1. Introduction

1.1 Need for an HRA assessment

In 2012, the Department for Environment, Food and Rural Affairs (Defra) announced a revised approach to the management of commercial fisheries in European Marine Sites (EMS). The objective of this revised approach is to ensure that all existing and potential commercial fishing activities are managed in accordance with Article 6 of the Habitats Directive.

This approach is being implemented using an evidence based, risk-prioritised, and phased basis. Risk prioritisation is informed by using a matrix of the generic sensitivity of the sub-features of EMS to a suite of fishing activities as a decision making tool. These sub-feature-activity combinations have been categorised according to specific definitions, as red, amber, green or blue.

Activity/feature interactions identified within the matrix as red risk have the highest priority for implementation of management measures by the end of 2013 in order to avoid the deterioration of Annex I features in line with obligations under Article 6(2) of the Habitats Directive.

Activity/feature interactions identified within the matrix as amber risk require a site-level assessment to determine whether management of an activity is required to conserve site features. Activity/feature interactions identified within the matrix as green also require a site level assessment if there are "in combination effects" with other plans or projects.

Site level assessments are being carried out in a manner that is consistent with the provisions of Article 6(3) of the Habitats Directive. The aim of this assessment is to determine whether additional management measures are required in order to ensure that fishing activity or activities will have no adverse effect on the integrity of the site.

The purpose of this site specific assessment document is to assess whether or not in the view of Devon & Severn Inshore Fisheries and Conservation Authority (D&S IFCA) the fishing activities fishtraps have a likely significant effect on the "intertidal mud", 'intertidal sand & muddy sand', 'intertidal mixed sediments', 'intertidal coarse sediment', 'intertidal seagrass beds' and 'water column of the Plymouth Sound & Estuaries EMS, and on the basis of this assessment whether or not it can be concluded that the fishtraps will not have an adverse effect on the integrity of this EMS.

This HRA represents a review of one of five HRAs, on the interaction of fish traps on features of the Plymouth Sound and Estuaries SAC, which were completed in January 2018 and sent to NE for their formal advice. As this was over two years ago and a Comprehensive Review of the Live Wrasse Fishery (a key pressure considered within the original HRA) has taken place, with changes in management of the fishery implemented over time, now is an appropriate time for a this HRA to be reviewed, and for formal advice to be requested from Natural England. To this effect, a resolution was passed by the D&S IFCA's Byelaw and Permitting Subcommittee (B&PSC) on 18th June 2020 that the Habitat Regulation Assessments, relevant to the Live Wrasse Pot Fishery are reviewed by D&S IFCA Officers and submitted to Natural England for formal advice.

1.2 Documents reviewed to inform this assessment

 Natural England's risk assessment Matrix of fishing activities and European habitat features and protected species¹

See Fisheries in Eivis matrix

¹ See Fisheries in EMS matrix:

- Reference list (Annex 1)
- Natural England's consultation advice (Annex 2)
- Site map(s) sub-feature/feature location and extent (Annex 3)
- Fishing activity data (map(s), etc.) (Annex 4)
- Mobile fishing permit byelaw map (Annex 5)
- Pressures Audit Trail (Annex 6)
- Three Year Comprehensive Review of the Live Wrasse Fishery in Devon and Severn IFCA's District (Annex 7)
- Paper provided to D&S IFCA's Byelaw and Permitting Sub-Committee, addressing concerns raised in the 2020 consultation on Amendments to the Permit Conditions to Manage the Live Wrasse Pot Fishery (Annex 8).

2. Information about the EMS

The Plymouth Sound & Estuaries EMS is made up of the Plymouth Sound & Estuaries SAC and the Tamar Estuaries Complex SPA (Figure 1, Annex 3). Plymouth Sound and its associated tributaries comprise a complex site of marine inlets. The ria systems entering Plymouth Sound (St John's Lake and parts of the Tavy, Tamar and Lynher), the large bay of the Sound itself, Wembury Bay, and the ria of the River Yealm are of international marine conservation importance because of their wide variety of salinity conditions and sedimentary and reef habitats. The high diversity of habitats and conditions gives rise to communities both representative of ria systems, and some very unusual features, including abundant southern Mediterranean-Atlantic species rarely found in Britain (English Nature, 2000). This site crosses the border between D&S IFCA and Cornwall IFCA.

2.1 Overview and qualifying features

Plymouth Sound and Estuaries qualifies as a SAC for the following Annex I habitats as listed in the EU Habitats Directive (Natural England, 2015a):

- Large shallow inlets and bays, the key sub-features are:
 - Intertidal rock
 - Circalittoral rock
 - Infralittoral rock
 - Subtidal mud
 - Subtidal sand
 - Subtidal seagrass beds
- Estuaries, the key sub-features are:
 - Circalittoral rock
 - Infralittoral rock
 - Intertidal mixed sediment
 - Intertidal mud
 - Intertidal rock
 - Intertidal seagrass beds
 - Lower-mid saltmarsh
 - Mid-upper saltmarsh
 - Pioneer saltmarsh
 - Subtidal mixed sediments
 - Subtidal mud
 - Subtidal sand
 - Subtidal seagrass beds
 - Transition & driftline saltmarsh
 - Upper saltmarsh
- Sandbanks which are slightly covered by seawater all the time, the key sub-features are:
 - Subtidal coarse sediment
 - Subtidal mixed sediment
 - Subtidal mud
 - Subtidal sand
 - Subtidal seagrass beds
- Atlantic salt meadows
- Mudflats & sandflats not covered by seawater at low tide, the key sub-features are:
 - Intertidal coarse sediment
 - Intertidal mixed sediments
 - Intertidal mud
 - Intertidal sand & muddy sand
 - Intertidal seagrass beds
- Reefs

- Circalittoral rock
- Infralittoral rock
- Intertidal rock

Plymouth Sound and Estuaries qualifies as a SAC for the following Annex II species as listed in the EU Habitats Directive (Natural England, 2015a):

- Allis shad (*Alosa alosa*)
- Shore dock (Rumex rupestris)

The Tamar Estuaries Complex qualifies as a SPA under the Birds Directive for (Natural England, 2015b):

- Nationally important populations of regularly occurring Annex 1 species, Avocets (Recurvirostra avosetta) and Little egrets (Egretta garzetta), the key supporting habitats are:
 - Annual vegetation of driftlines
 - Coastal reedbeds
 - Freshwater & coastal grazing marsh
 - Intertidal mixed sediments
 - Intertidal mud
 - Intertidal sand & muddy sand
 - Intertidal seagrass beds
 - Water column
 - Saltmarsh

2.2 Conservation Objectives

The site's conservation objectives which apply to the **Special Area of Conservation** and the natural habitat and/or species for which the site has been designated are to ensure that, subject to natural change, the integrity of the site is maintained or restored as appropriate, and that the site contributes to achieving the Favourable Conservation Status of its qualifying features, by maintaining or restoring:

- the extent and distribution of qualifying natural habitats and habitats of the qualifying species
- the structure and function (including typical species) of qualifying natural habitats
- the structure and function of the habitats of qualifying species
- the supporting processes on which qualifying natural habitats and the habitats of qualifying species rely
- the populations of qualifying species
- the distribution of qualifying species within the site

The site's conservation objectives which apply to the **Special Protection Area** and the individual species and/or assemblage of species for which the site has been classified are to ensure that, subject to natural change, the integrity of the site is maintained or restored as appropriate, and that the site contributes to achieving the aims of the Wild Birds Directive, by maintaining or restoring:

- the extent and distribution of the habitats of the qualifying features
- the structure and function of the habitats of the qualifying features
- the supporting processes on which the habitats of the qualifying features rely
- the populations of the qualifying features
- the distribution of the qualifying features within the site

3. Interest feature(s) of the EMS categorised as 'red' risk and overview of management measure(s) (if applicable)

- Subtidal rock and reef communities were categorised as "red" risk against all demersal towed gear and towed dredges. In January 2014 D&S IFCA introduced the Mobile Fishing Permit Byelaw, which prohibits the use of towed gear within this EMS (Map Annex 5).
- Seagrass bed communities were categorised as "red" risk against towed demersal gear, dredges, intertidal handwork, crab tiling, and digging with forks. At that time, only subtidal seagrass beds were considered as a sub-feature of the site which would not be exposed to intertidal handwork, crab tiling or digging with forks. In January 2014 D&S IFCA introduced the Mobile Fishing Permit Byelaw, which prohibits the use of towed gear within this EMS (Map Annex 5).

4. Information about the fishing activities within the site

Fish traps are occurring in Plymouth Sound SAC. A pot fishery for wild wrasse has developed in Plymouth for use as cleaner fish in salmon aquaculture in Scotland. The species targeted are four out of the five that are common in the south west: Ballan (*Labrus bergylta*), Goldsinny (*Ctenolabrus rupestris*), Corkwing (*Symphodus melops*) and Rock Cook (*Centrolabrus exoletus*). The fishery is thought to have begun in Plymouth around March 2015 and D&S IFCA were informed of the fishery by Cornwall IFCA in September 2016. There are four known vessels which currently fish for wrasse in D&S IFCA's District. Whilst the fishery for wrasse could potentially take place all year fishers tend not to fish for wrasse in January and February each year, and the period May–mid-July is currently closed for fishing under D&S IFCA's Potting Permit Byelaw Conditions, amended in 2018(see Section 4.2). Therefore, the fishery typically operates between March–May and mid-July–December. The parlour pots used are specifically deigned to catch wrasse (Figure 1), which are lightweight (3.7kg) and fitted with wrasse escape gaps. They measure 72Lx40Wx28H.



Figure 1 - Wrasse pot used by fisherman ©D.Cresswell

In 2016 and the beginning of 2017 the four vessels had 120-200 pots each. The vessels' sizes ranged from 5m to up to 8m and work to depths of 12m maximum. They mostly worked within Plymouth Sound, south of the breakwater and along the shore from Mount Batten Breakwater down to the Mew Stone. Three of these vessels also fished within Cornwall IFCA District from Fort Picklecombe to Rame Head. Detailed information on the wrasse fishery can be seen in the PDFs attached at the end of Section 4 (Page 11).

D&S IFCA undertook a survey within the SAC in May 2016 (prior to the wrasse fishery becoming known to the Authority) to determine the level of activity occurring (Annex 4, figure 1). A total of 24 buoys/bottles were unmarked and of this, seven located near Batten Bay were thought to be no longer active as were covered with seaweed and five were located outside the SAC. Commercial vessel three was seen potting within the SAC using similar unmarked bottles to those found in the area. However, the vessels fishing for wrasse did not have potting permits at the time and therefore the unmarked buoys may have belonged to them.

A literature review and desk top research of wrasse and live wrasse fisheries was undertaken in late 2016/early 2017 (see embedded document) and the findings were reported to the D&S IFCA's Byelaw and Permitting Sub-Committee (B&PSC). Management of the Live Wrasse Fishery then proceeded as detailed in Section 4.1 – Section 4.3.



A review of wrasse ecology and fisheries

4.1 Management of the Live Wrasse Pot Fishery

Five initial management measures were established in July 2017, following a period of public consultation and consideration by D&S IFCA's B&PSC and the Full Authority. These management measures:

1. To establish a Fully Documented Fishery

Under Paragraph 17 of the Potting Permit Byelaw, those permit holders who wish to engage in the Live Wrasse Pot Fishery are required to provide relevant fishery information to the Authority. The following information is required:

- 1. The name and contact details of the Salmon Farm company, agent or associated company who the fishermen are supplying live wrasse to.
- 2. Name and contact details of transport company.
- 3. Transport documents for all those consignments sent to the Salmon Farm company.
- 4. Number of pots actively being used in the Live Wrasse Fishery.
- 5. Completion of weekly returns including information on the dates and times of hauling, location of strings, number of strings hauled, number of pots hauled, and the number of wrasse retained on board per day.

Fishermen will also be required to allow D&S IFCA officers on board their vessels to collect catch data for the fishery.

2. Pot Limitations

The maximum number of pots per permit holder shall not exceed 120.

3. Marking of gear

- a. Every pot used for the capture of live wrasse must be marked with a tag that is issued by D&S IFCA, to allow for identification of the wrasse pots and aid compliance of the effort restrictions.
- b. All strings of wrasse pots to be used to capture live wrasse must be marked with a buoy or dahn, and each buoy or dahn must be marked with WRA together with the vessels PLN. This is for identification purposes to differentiate wrasse pots from other potting gear used for the capture of Crustacea and Molluscs.
- c. Strings of pots used for the capture of live wrasse must be used solely for that purpose.

4. Closed Season

The period between 1st April and 30th June will be closed to the live wrasse pot fishery.

5. Minimum and maximum conservation reference sizes

To introduce Minimum and Maximum Conservation Reference Sizes for five species of wrasse:

- a. Ballan and cuckoo wrasse less than 150mm or greater than 230mm
- b. Corkwing, rock cook and goldsinny wrasse less than 120mm or greater than 230mm

4.2 Initial Management Review Process (2017-2018):

- The Authority decided that if there is an increase in the number of vessels entering the Live Wrasse Fishery this will trigger a review of the permit conditions for the Live Wrasse Fishery, and may lead to further changes to the permit conditions, which may include a reduction in the number of pots per vessel.
- The Authority decided that a review of the management of the Live Wrasse Fishery was to be undertaken in November 2017. Data collected from fishermen and on-board surveys informed the review of the permit conditions for the Live Wrasse Fishery, In November 2017 a report on the analysis of the wrasse fishery data collected from on-board surveys and returns data from the fishermen (see link to PDF below) was presented to the D&S IFCA's B&PSC. The B&PSC recommended proposed changes to management measures for the Live Wrasse Fishery, which were implemented in August 2018 following a period of public consultation and consideration by the B&PSC and the Full Authority. The implemented changes were:
 - to amend the slot size for corkwing to 140mm to 180mm
 - to change the closed season to May 1st to 15th July.

Guidance for the live wrasse fishery:

Further to the regulatory conditions, D&S IFCA has developed additional guidance to support these measures and the fishery. This guidance is in the form of voluntary measures to be adopted by those fishermen participating in the Live Wrasse Fishery.

- 1. A series of small closed zones to the Live Wrasse Pot Fishery or 'No Wrasse Pot Zones' have been identified through discussions with the fishermen. These areas lie within the fishery area in the Plymouth Sound and associated area and include reef habitat known to be favoured by the wrasse species fished. Figures 2 and 3 (Annex 4) show the areas closed to the Live Wrasse Fishery, which were updated in 2018, in consultation with the fishers. There is also an eastern limit to the fishery to prevent its spread along the coast from Plymouth Sound, containing the effort and allowing for robust repeat monitoring.
- 2. Mount Batten Breakwater is known to be a popular angling mark and in order to remove any conflict with anglers in this area, fishermen are requested to keep their pots 30m from the pier.

Failure to meet all conditions set out in this policy statement may also trigger a review of the permit conditions. In addition to formal management under the Potting Permit conditions, the Authority may introduce further voluntary measures to support the management of the Live Wrasse Fishery. Failure to adhere to these voluntary measures may lead to a review of the permit conditions.

4.3 Further Live Wrasse Pot Fishery Management Review Processes (2018 – 2020)

In November 2018, the D&S IFCA's B&PSC was presented with the Live Wrasse Data Analysis November 2018 report (embedded below), a report on the Formal Review of the Live Wrasse Pot Fishery (embedded below), and a summary paper titled Current Research relating to the Live Wrasse Fisheries in the South West (embedded below). Members recommended that (subject to the findings of further evidence presented by D&S IFCA Officers) there should be no changes to the current management of the Live Wrasse Pot Fishery. Management includes both the Potting Permit Conditions and separate Policy & Guidance. Subsequently, in February 2019, the B&PSC was

presented with an addendum to the Live Wrasse Data Analysis (Nov 18) report. Members endorsed the findings of this report and recommended that existing management measures for the Live Wrasse Pot Fishery be maintained, and that a Comprehensive Review of the Live Wrasse Pot Fishery be undertaken at the end of 2019, reflecting the three years of data collected by that point.

Data collection for the Live Wrasse Pot Fishery in 2019 ended in December 2019, allowing for production of the Three-Year Comprehensive Review of the Live Wrasse Fishery in D&S IFCA's District (embedded below), which was presented to the B&PSC in February 2020.

Data analyses, carried out as part of the Three Year Comprehensive Review of the Live Wrasse Fishery, have shown that landings per unit effort and catch per unit effort have remained stable over the fishery as a whole, and for most wrasse species, for the 2017–2019 period (Figures 2 and 4 in Annex 7). This indicates that the fishery, for most wrasse species, is not overexploited and that the current management measures are an effective way to manage the fishery. However, the data analysis has highlighted concerns regarding rock cook wrasse. While Landings Per Unit Effort (LPUE) and Catch Per Unit Effort (CPUE) appear to be stable or increasing for most species (Figures 5-6, 8-9 and 14-15 in Annex 7), these measures have both declined for rock cook over the 2017–2019 period (see Figures 11 and 12 in Annex 7). It is on this basis that the D&S IFCA's B&PSC recommended the prohibition of removal of rock cook from a fishery by all Potting Permit holders. including those prosecuting the Live Wrasse Fishery. This change to the Potting Permit Byelaw Conditions has completed its period of public consultation and subsequently the resolution was passed at the B&PSC meeting on 18th June 2020. Overall, analyses presented in the Three-Year Comprehensive Review of the Live Wrasse Fishery do not provide evidence to suggest that the fishery is unsustainable for the other species; conversely, corkwing wrasse CPUE appears to have increased over the 2017–2019 period.

To date, fishers have complied well with the voluntary closed areas, with three seemingly unintentional infringements in 2019 by a fisher who was new to the fishery. However, the fisher was informed of their non-compliance and strings were then moved accordingly. Given the general compliance of the voluntary closed areas it would undermine the fishers to make the closed areas mandatory. Having voluntary closed areas allows D&S IFCA to involve the stakeholders resulting in a valued co-management approach that is thought to improve compliance over entirely top-down imposition of management measures.

Overall, most fishers have generally complied with the Potting Permit Byelaw conditions, including requirements under Paragraph 17 for the fishers to submit relevant fisheries information as required by D&S IFCA. However, concerns have been raised regarding prior repeated non-compliance by a single fisher/vessel ('Vessel 3'). D&S IFCA Officers held a meeting with all fishers and the salmon supply agent in March 2020 to reiterate the importance of submitting landings forms and allowing observers on board, in addition to providing sales notes that detail the numbers of wrasse sold on by the fishers. At this meeting, and in a follow-up letter dated 7th April 2020, D&S IFCA advised that if fishers do not provide this documentation they will be in breach of Paragraph 17 of the Potting Permit Byelaw, and made all fishers aware of their obligations to provide relevant data as requested and the implications of non-compliance with all Byelaw Conditions, which would be investigated and could result in prosecution. The owner of vessel 3 was prosecuted on three breaches of Live Wrasse permit conditions in 2019. These offences, which included not marking his fishing gear correctly and two instances of not having tags on his pots were heard in the Magistrates' court in August and September 2019 and fines of £2,532 were issued. Vessel 3 has not previously received observer surveys due to the small size of the vessel. In 2019 D&S IFCA developed a method of observing this vessel and its catch using D&S IFCA's enforcement vessel. This will continue to allow observer surveys to be carried on this vessel in 2020, provided that sea state is reasonable. In addition, fishers have agreed to complete a sub-sample of the first 20 pots hauled on one day per week of fishing in order to complement the observer surveys and fishers' landings forms. These different data collection methods should increase the evidence provision of the IFCA and lead to greater compliance.











Wrasse Data

Analysis 2017.pdf Wrasse Fishery Data

November 2018 Live Addendum to 2018 Wrasse Report

Wrasse formal review supplement (Curtin, Henly and Stewart (2020). Three

Other fishing activities within the Plymouth Sound and Estuaries EMS are described in the Fishing Activity Report (Gray, 2015).

5. Test for Likely Significant Effect (LSE)5.1 Table 1: Assessment of LSE

5.1 Table 1: Assessment of LS					
1. Is the activity/activities directly	No				
connected with or necessary to					
the management of the site for					
nature conservation?					
2. What pressures (such as	SAC				
abrasion, disturbance) are	 Abrasion/d 	listurbance of the substrate on the			
potentially exerted by the gear	surface of	the seabed			
type(s)	 Removal of 	of non-target species			
	 Removal of 	of target species			
	SPA				
	 Above wat 	er noise			
	 Abrasion/d 	listurbance of the substrate on the			
	surface of	the seabed			
	Removal of	f non-target species			
		of target species			
	 Visual dist 	• ,			
		pressures audit trail			
3. Is the feature potentially		as a Potting Permit Byelaw and through			
exposed to the pressure(s)?		here any future changes or			
		this activity occur within Plymouth			
		ries EMS. D&S IFCA has brought in			
		asures for the wrasse fishery (see			
	_	ockyard Port of Plymouth Order 1999			
	prohibits fishing in some areas of the SAC.				
4. What are the potential		vessels are known to pot for wrasse			
effects/impacts of the pressure(s)		Disturbance and abrasion of the			
on the feature, taking into	substrate could o	ccur from landing of deployed pots on			
account the exposure level?		novement/recovery of the pots (Coleman			
-	et al. 2013). Potti	ng is not thought to be currently			
	occurring on the	sub-features assessed. Potting for			
	wrasse generally	occurs on rocky reef and seaweed			
	covered areas. TI	herefore, it is unlikely that potting would			
	occur in the intert	idal sediments in the future (Annex 4,			
	Figure 4).				
		t thought to be occurring in the SPA,			
		ance to birds and impact on supporting			
		nt to be negligible.			
5. Is the potential scale or	Alone	No , there is no likelihood of significant			
magnitude of any effect likely to		adverse effect on the interest features,			
be significant?		as a stand-alone project.			
	In-combination	See section 8 for more information.			
6. Have NE been consulted on	No, not at this sta	age.			
this LSE test? If yes, what was					
NE's advice?					

6. Appropriate Assessment

6.1 Potential risks to features

An Appropriate Assessment is not required as the TLSE concluded that this activity would not have a significant effect, either alone or incombination

Table 2: Summary of Impacts

N/A

7. Conclusion

N/A

8. In-combination Assessment

8.1 Other Fishing Activities

The following fishing activities are either occurring or have not been able to have been ruled out as occurring in the Plymouth Sound and Estuaries EMS.

Handworking – Activity occurs on the intertidal and not believed to interact with features assessed. Therefore, no in-combination effect thought to be possible.

Crab tiling - Activity occurs at a high level on the intertidal mudflats within Plymouth Sound and Estuaries SAC. However, this activity appears to be occurring in the Tamar, Tamerton Lake and the mouth of the Tavy. There are no records of fish traps being used in these areas, therefore, no in-combination effect thought to be possible.

Digging with forks - Activity occurs on the intertidal sand and mudflats of the estuaries. It is not known to occur within Plymouth Sound. Therefore, no in-combination effect thought to be possible.

Shrimp push nets - There are no records of this activity taking place, but it has not been able to be ruled out. Therefore, no in-combination effect thought to be possible.

Pots/ creels - Potting occurs on a low-medium level within Plymouth Sound and Estuaries SAC. There are no records of potting activities taking place in the intertidal sediments, but they have not been able to be ruled out. Therefore, no in-combination effect thought to be possible.

Cuttlepots – Activity not occurring, therefore no in-combination effect thought to be possible.

Commercial diving - Activity not believed to be occurring/ occurring at a very low level. Therefore, no in-combination effect thought to be possible.

Beach seine/ ring nets - There are no records of beach seine nets, but it has not been able to be ruled out. Ringnets occur in the subtidal and not believed to interact with features assessed. Therefore, no in-combination effect thought to be possible.

Purse seine - Activity occurs in the subtidal and not believed to interact with features assessed. There are no records of this activity taking place, but it has not been able to be ruled out. Therefore, no in-combination effect thought to be possible.

Drift, gill, trammel & entangling nets - Activity thought to only occur in the subtidal and not believed to interact with features assessed. Therefore, no in-combination effect thought to be possible.

Fyke and stakenets - There are no records of these activities taking place, but they have not been able to be ruled out. Therefore, no in-combination effect thought to be possible.

Longlines - There are no records of these activities taking place in the intertidal, but they have not been able to be ruled out. Therefore, no in-combination effect thought to be possible.

Handlines, Jigging and trolling - There are no records of these activities taking place in the intertidal, but they have not been able to be ruled out. Therefore, no in-combination effect thought to be possible.

Therefore, in light of the above considerations D&S IFCA concludes there is no likelihood of significant adverse effect on the interest features from in-combination effects with other fishing activities addressed within section 8.1.

8.2 Other Activities

Plymouth Sound and Estuaries EMS is a busy site, with other commercial ongoing plans/projects from different sectors where impacts could combine.

Currently there are proposed plans or projects in Plymouth Sound and Estuaries EMS which could theoretically interact with the sub-features addressed. These activities have been included following the informal advice from Natural England.

Description: Maintenance dredging within Western Mill Lake and North Yard at HMNB Devonport which is carried out twice yearly; the current marine license extends to 2028. Includes trailer suction hopper dredging carrying out the majority of maintenance and additional small-scale dredging techniques: plough, grab and submersible pump dredging. A maximum amount of 500,000m³ of silt and 50,000m³ of sand will be removed during the 10 year license period.

Pressures:

- Abrasion/disturbance of the substrate on the surface of the seabed
- Changes in suspended solids (water clarity)
- Habitat structure changes removal of substratum (extraction)
- Litter
- Organic enrichment
- Penetration and/or disturbance of the substrate below the surface of the seabed, including abrasion
- Removal of target species
- Removal of non-target species
- Siltation rate changes, including smothering
- Hydrocarbon & PAH contamination. Includes those priority substances listed in Annex II of Directive 2008/105/EC.
- Introduction of other substances (solid, liquid or gas)
- Introduction or spread of non-indigenous species
- Synthetic compound contamination (incl. pesticides, antifoulants, pharmaceuticals). Includes those priority substances listed in Annex II of Directive 2008/105/EC.
- Transition elements & organo-metal (e.g. TBT) contamination. Includes those priority substances listed in Annex II of Directive 2008/105/EC.

In-combination assessment: At the current level of fishing activity it is thought that no incombination effects will lead to the conservation objectives not being met for the features assessed.

Description: Previously, D&S IFCA have granted dispensation for annual Marine Biological Association (MBA) scientific survey work on research vessel Sepia within the EMS to fish for scientific purposes. Activity involving 4m beam trawl in West Mud (Tamar) and Yealm Mouth, demersal otter trawl in Bigbury bay, and rectangle dredge in New Ground (Plymouth Sound), Mewstone and Stoke Point. This dispensation is currently under review for interactions with all sensitive features, and will require thorough assessments before being granted or declined.

Pressures:

- Abrasion/disturbance of the substrate on the surface of the seabed
- Changes in suspended solids (water clarity)
- Litter
- Organic enrichment

- Penetration and/or disturbance of the substrate below the surface of the seabed, including abrasion
- Removal of target species
- Removal of non-target species
- Siltation rate changes, including smothering
- Hydrocarbon & PAH contamination. Includes those priority substances listed in Annex II of Directive 2008/105/EC.
- Introduction of other substances (solid, liquid or gas)
- Introduction or spread of non-indigenous species
- Synthetic compound contamination (incl. pesticides, antifoulants, pharmaceuticals). Includes those priority substances listed in Annex II of Directive 2008/105/EC.
- Transition elements & organo-metal (e.g. TBT) contamination. Includes those priority substances listed in Annex II of Directive 2008/105/EC.

In-combination assessment: An HRA and MCZ assessment is currently being undertaken in order to establish any individual or in-combination effects. It is unlikely that in-combination effects will lead to the conservation objective's not being met for the features assessed.

SPA:

Description: Kinterbury Helicopter site includes construction of helicopter landing pad, demolition of three buildings, construction of a new building and modifications of one building.

Pressures:

- Above water noise
- Visual disturbance

In-combination assessment: Potting thought to only occur in the subtidal and not believed to interact with features assessed. Therefore, no in-combination effect thought to be possible.

Description: Trevol Jetty refurbishment, Torpoint.

Pressures:

- Abrasion/disturbance of the substrate on the surface of the seabed
- Litter
- Penetration and/or disturbance of the substrate below the surface of the seabed, including abrasion
- Above water noise
- Visual disturbance

In-combination assessment: Potting thought to only occur in the subtidal and not believed to interact with features assessed. Therefore, no in-combination effect thought to be possible.

Other: The impact of future plans or projects will require assessment in their own right, including accounting for any in-combination effects, alongside existing activities.

D&S IFCA concludes there is no likelihood of significant adverse effect on the interest features from in-combination effects with other plans or projects addressed within section 8.2.

9. Summary of consultation with Natural England

The original assessment (version 1) was formally signed off by Natural England on 03/05/2016. The activities (cuttlepots and fishtraps) were not believed to be occurring at that time. A reassessment for fishtraps was sent for informal advice to Natural England in April 2017 (version 2) after new information revealed an emergent Live Wrasse Pot Fishery. Version 3 contained amendments due to updated management measures. This version (version 4) accounts for the changes that have occurred in the two years since version 3, including the completion of the

Comprehensive Review of the Live Wrasse Fishery and changes in management of the fishery implemented over time. Cuttlepots have been assessed in a separate HRA.

10. Integrity test

It can be concluded that the activities assessed in this HRA, fish traps, alone or in-combination, do not adversely affect the assessed sub-features of the Plymouth Sound and Estuaries SAC and that future activity, at the levels anticipated, will not foreseeably have an adverse effect on these sub-features of the site. Due to the D&S IFCA's Potting Permit Byelaw the number of potters in the District can be monitored. The permitting system allows for adaptive management and changes have been made to the permit conditions, via a consultation.

Annex 1: Reference list

Coleman, R.A., Hoskin, M.G., von Carlshausen, E. and Davis, C.M. (2013) Using a no-take zone to assess the impacts of fishing: sessile epifauna appear insensitive to environmental disturbances from commercial potting. Journal of Experimental Marine Biology and Ecology. 440: 100-107.

English Nature (2000) PLYMOUTH SOUND AND ESTUARIES: European Marine Site. English Nature's advice given under Regulation 33(2) of the Conservation (Natural Habitats &c.) Regulations 1994

Gray, K (2015) Fishing Activities Currently Occurring in the Plymouth Sound and Estuaries European Marine Site (SAC and SPA), Devon and Severn IFCA Report

MAGIC (2015) Multi-Agency Geographic Information for the Countryside interactive map http://magic.defra.gov.uk/magicmap.aspx?startTopic=magicall&chosenLayers=sacIndex&sqgridref = SX472506&startscale=500000

Natural England (2015a) Marine conservation advice for Special Area of Conservation: Plymouth Sound and Estuaries (UK0013111)

Natural England (2015b) Marine conservation advice for Special Protection Area: Tamar Estuaries Complex (UK9010141)

Annex 2: Natural England's Consultation Advice

N/A

Annex 3: Site Map

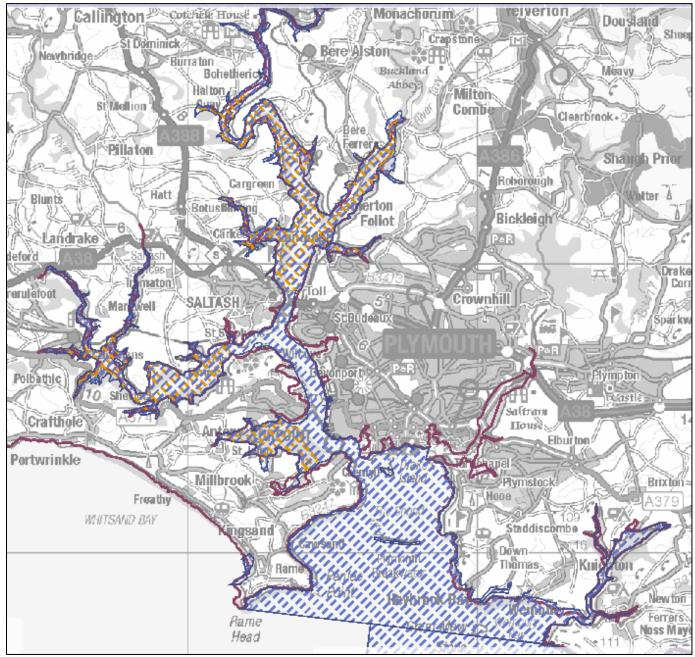


Figure 1 - Area of SAC (blue hatched) and SPA (Orange hatched) (MAGIC, 2015)

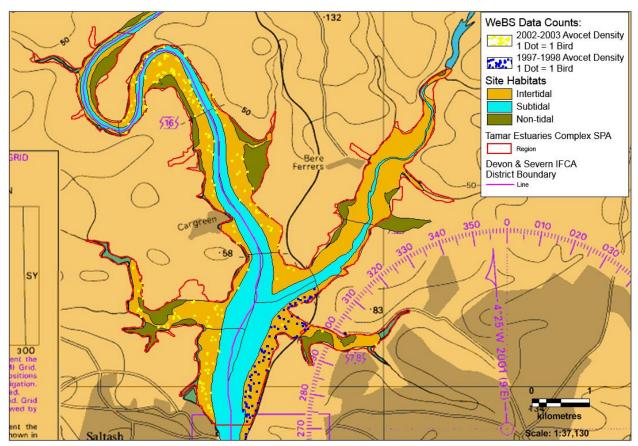


Figure 2 - Tamar Estuaries Complex SPA and WeBS data for Avocet density (in November, December, January and February 1997-1998 & 2002-2003).

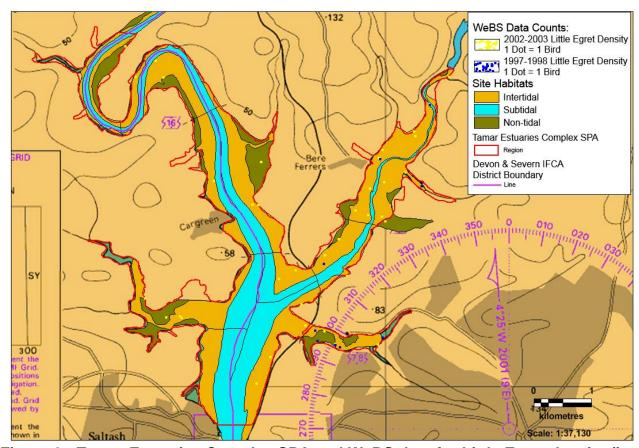


Figure 3 - Tamar Estuaries Complex SPA and WeBS data for Little Egret density (in November, December, January and February 1997-1998 & 2002-2003)

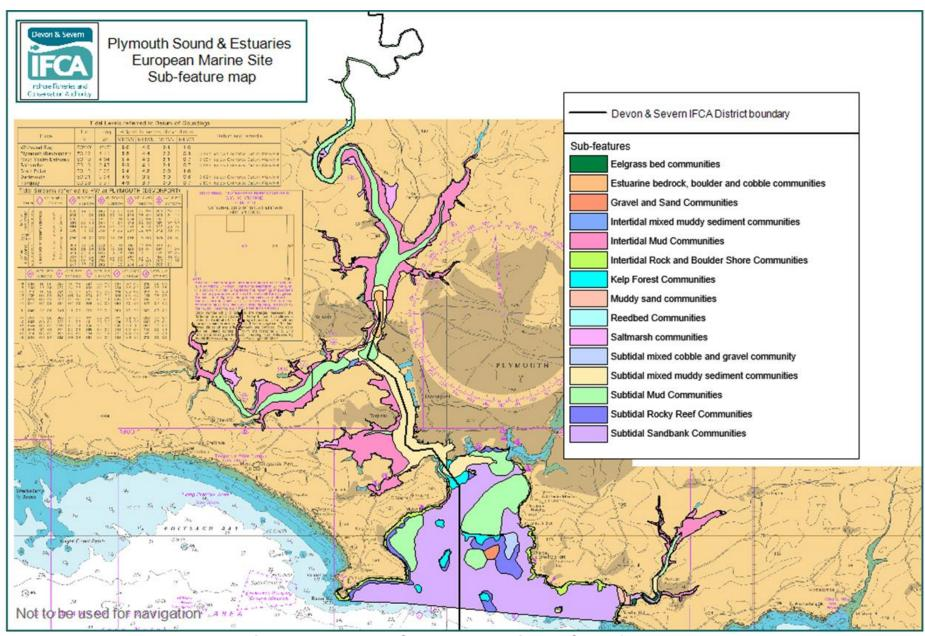


Figure 4 - Plymouth Sound & Estuaries EMS sub-features

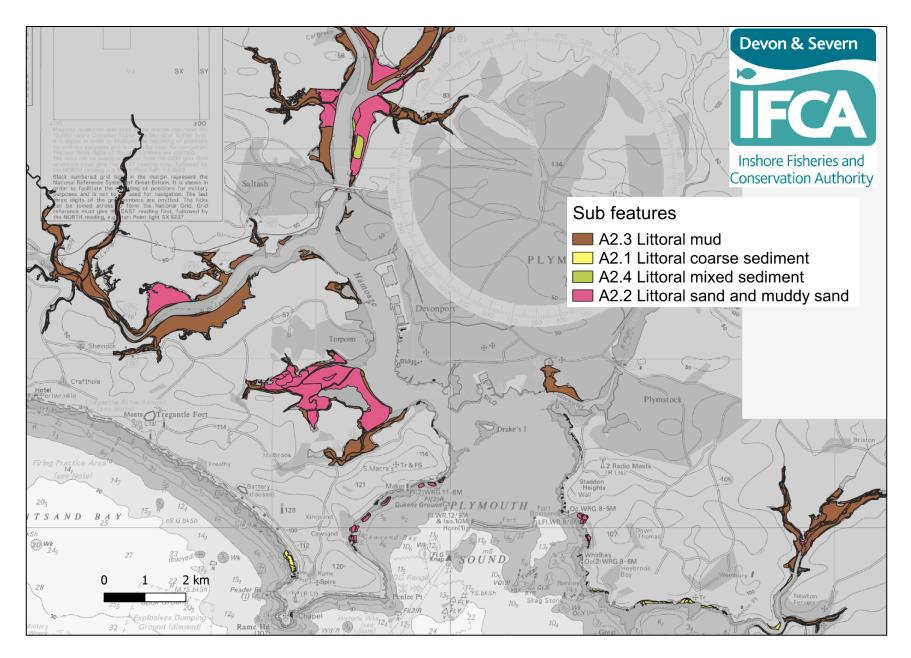


Figure 5– Plymouth Sound and Estuaries intertidal sediment features

Annex 4: Fishing activity maps

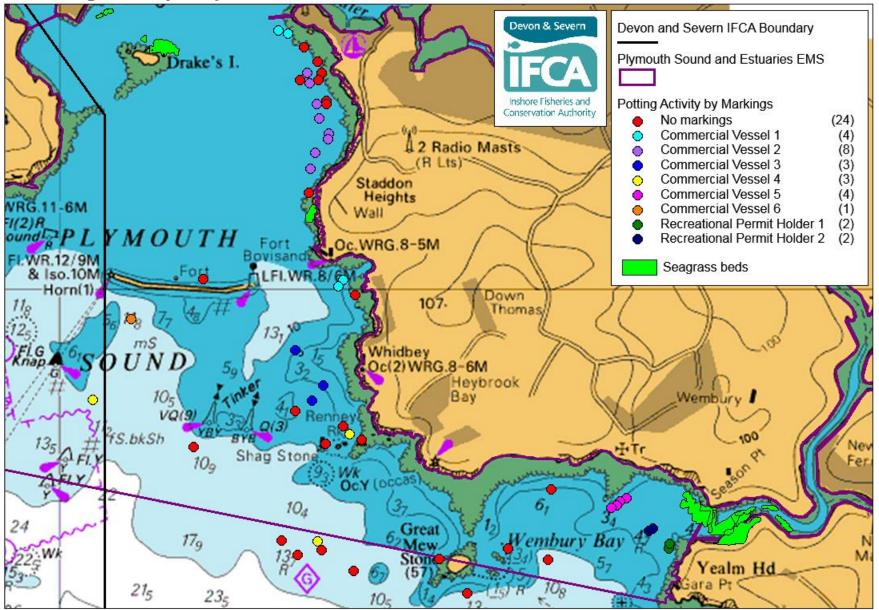


Figure 1 - Potting activity (markings on buoys) recorded within and near Plymouth Sound and Estuaries EMS in May 2016.

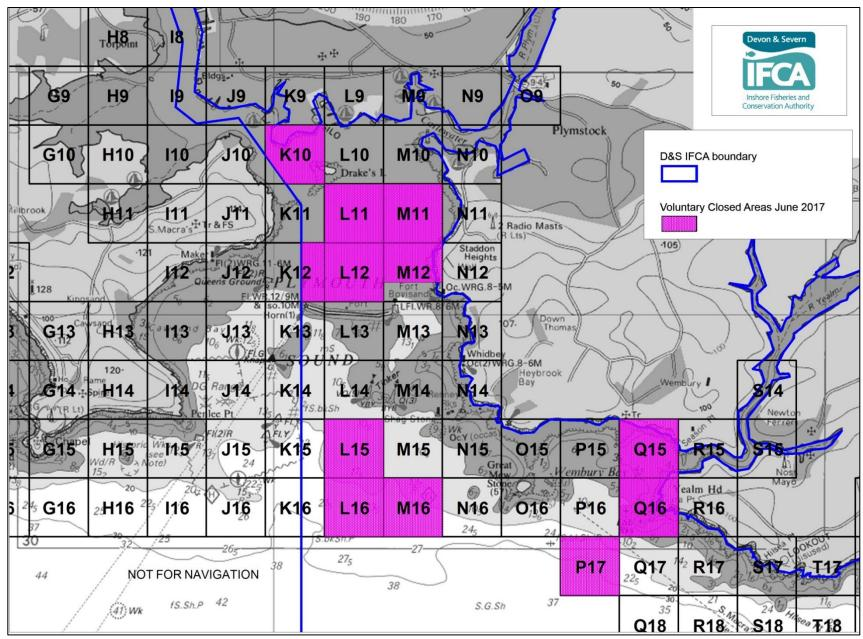


Figure 2 - Voluntary closed areas to the Live Wrasse Fishery (implemented end of June 2017)

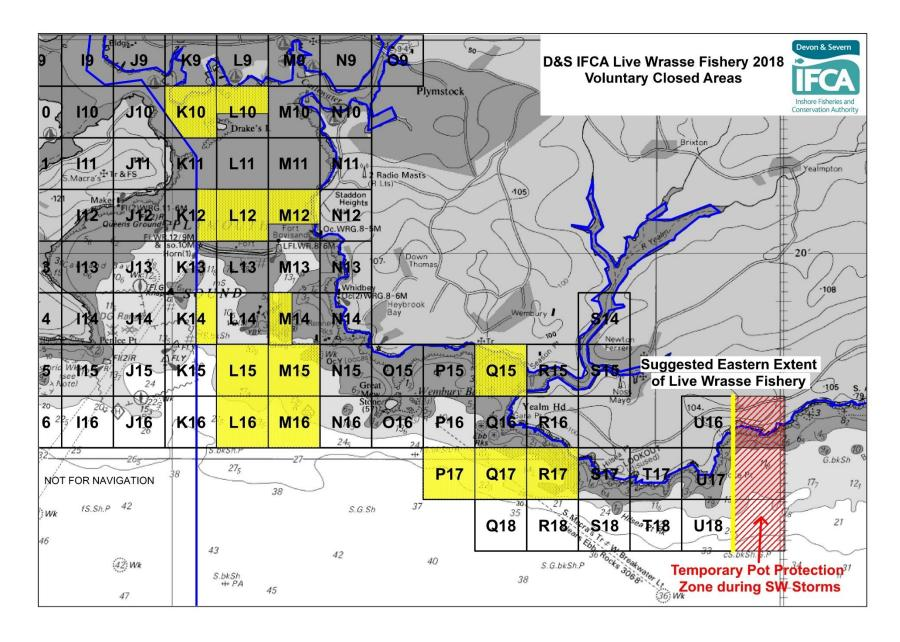


Figure 3 - Voluntary closed areas (yellow boxes) to the Live Wrasse Fishery (implemented 2018, superseding previous closed areas)

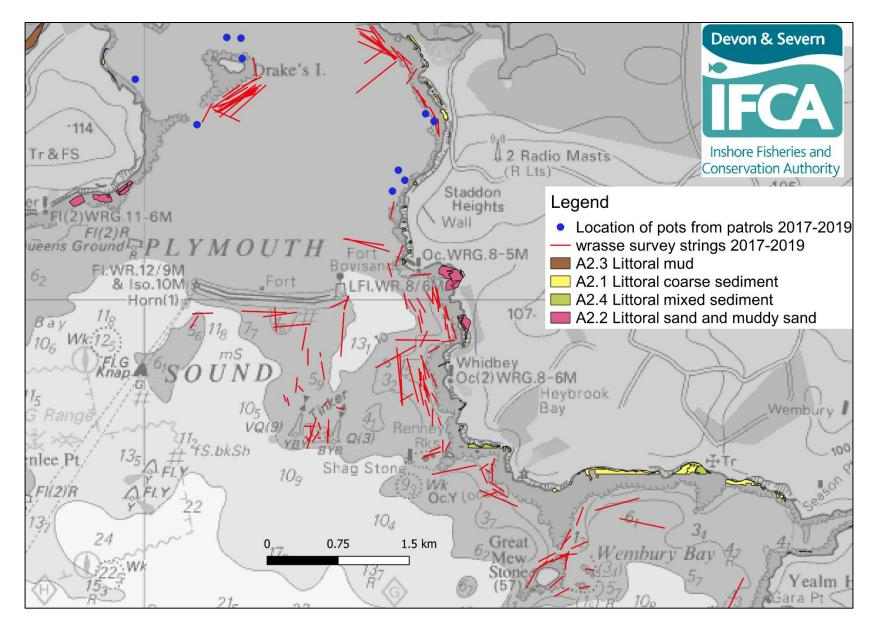


Figure 4 - Strings of wrasse pots surveyed during on board wrasse surveys during 2017–2019, and pots of all types noted on potting patrols during 2017–2019, superimposed on intertial sediment sub-features of Plymouth Sound and Estuaries SAC

Annex 5: Mobile Fishing Permit Byelaw map

(Annex 4 of D&S IFCA's Mobile Fishing Permit Conditions 2020)

Annex 4 Plymouth Sound and Estuaries - No access to vessels using demersal mobile gear

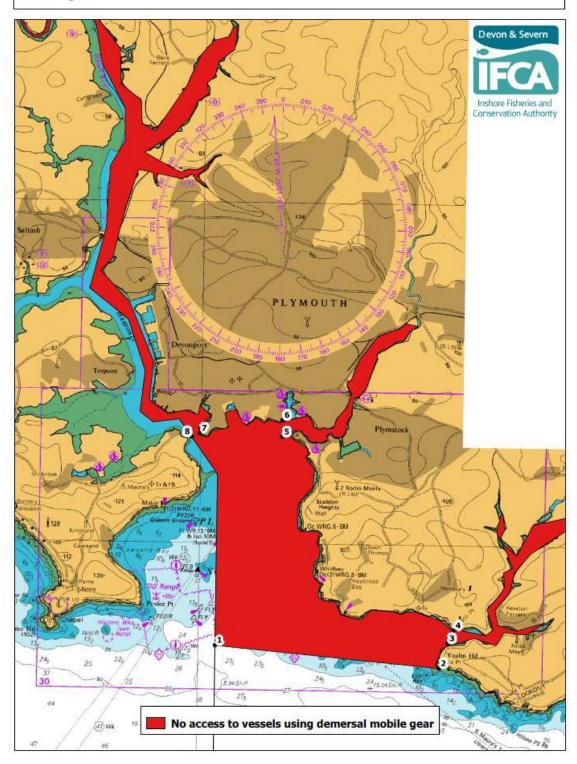


Figure 1. There is no access to demersal mobile gear within the areas of Plymouth Sound and Estuaries shown by the red bounding polygon. Coordinates of this area, marked by numbers in white circles, are given below.

Latitude and Longitude positions marked on Figure 1 (Annex 5) above:

Point						
Number		Latitude		Lo	ngitude	
1	50°	18.484'	N	004°	09.600'	W
2	50°	18.192'	N	004°	04.458'	W

Landward boundary follows mean high water to Yealm Estuary Closing Line Point

number		Latitude		L	ongitude	9
3	50°	18.560'	Ν	004°	4.268'	W
4	50°	18.749'	Ν	004°	4.133'	W

Landward boundary follows mean high water to Plym Estuary Closing Line

Point number		Latitud	le	_		Longit	tude
5	50°	21.556'	N		004°	8.130'	W
6	50°	21.801'	N		004°	8.130'	W

Landward boundary follows mean high water to Tamar Estuary Closing Line Point

number	L	atitude			Longi	tude
7	50°	21.592'	Ν	004°	10.026'	W
8	50°	21.540'	N	004°	10.206'	W

Point 8 returning to point 1 is the Western District boundary.

Annex 6: Pressures Audit Trail

	SAC Sub-feature(s) & Screening Justification							
Traps Pressure(s)	Intertidal coarse sediment	Intertidal mixed sediments	Intertidal mud	Intertidal sand and muddy sand				
Abrasion/disturbance of the substrate on the surface of the seabed	Sensitivity: NS IN – Need to consider spatial scale/intensity of activity to determine likely magnitude of pressure	Sensitivity: S IN – Need to consider spatial scale/intensity of activity to determine likely magnitude of pressure	Sensitivity: S IN – Need to consider spatial scale/intensity of activity to determine likely magnitude of pressure	Sensitivity: S IN – Need to consider spatial scale/intensity of activity to determine likely magnitude of pressure				
Genetic modification & translocation of indigenous species				Sensitivity: IE OUT - the fleet operates in local area only so risk considered extremely low				
Hydrocarbon & PAH contamination. Includes those priority substances listed in Annex II of Directive 2008/105/EC.	Sensitivity: NS OUT - Insufficient activity levels to pose risk of large scale pollution event	Sensitivity: NS OUT - Insufficient activity levels to pose risk of large scale pollution event	Sensitivity: NS OUT - Insufficient activity levels to pose risk of large scale pollution event	Sensitivity: NS OUT - Insufficient activity levels to pose risk of large scale pollution event				
Introduction of other substances (solid, liquid or gas)	Sensitivity: IE OUT - Insufficient activity levels to pose risk of large scale pollution event	Sensitivity: IE OUT - Insufficient activity levels to pose risk of large scale pollution event	Sensitivity: IE OUT - Insufficient activity levels to pose risk of large scale pollution event	Sensitivity: IE OUT - Insufficient activity levels to pose risk of large scale pollution event				
Introduction or spread of non- indigenous species	Sensitivity: IE OUT - Fleet operates in local area only so risk considered extremely low	Sensitivity: S OUT - Fleet operates in local area only so risk considered extremely low	Sensitivity: IE OUT - Fleet operates in local area only so risk considered extremely low	Sensitivity: S OUT - Fleet operates in local area only so risk considered extremely low				
Litter	Sensitivity: IE OUT - Insufficient activity levels to pose significant risk	Sensitivity: IE OUT - Insufficient activity levels to pose significant risk	Sensitivity: IE OUT - Insufficient activity levels to pose significant risk	Sensitivity: IE OUT - Insufficient activity levels to pose significant risk				
Penetration and/or disturbance of the substrate below the surface of the seabed, including abrasion	Sensitivity: NS OUT – Penetration of the substrate from anchoring when potting, occurs on such an infrequent basis that the impact would be minimal.	Sensitivity: S OUT – Penetration of the substrate from anchoring when potting, occurs on such an infrequent basis that the impact would be minimal.	Sensitivity: S OUT – Penetration of the substrate from anchoring when potting, occurs on such an infrequent basis that the impact would be minimal.	Sensitivity: S OUT – Penetration of the substrate from anchoring when potting, occurs on such an infrequent basis that the impact would be minimal.				
Removal of non-target species				Sensitivity: S OUT – selectivity of pots results in low incidental by-catch				
Synthetic compound contamination (incl. pesticides, antifoulants,	Sensitivity: IE	Sensitivity: NS	Sensitivity: IE	Sensitivity: NS				

pharmaceuticals). Includes those	OUT - Insufficient activity levels	OUT - Insufficient activity levels	OUT - Insufficient activity levels	OUT - Insufficient activity levels
priority substances listed in Annex	to pose risk of large scale	to pose risk of large scale	to pose risk of large scale	to pose risk of large scale
II of Directive 2008/105/EC.	pollution event	pollution event	pollution event	pollution event
Transition elements & organo-metal	Sensitivity: IE	Sensitivity: NS	Sensitivity: IE	Sensitivity: NS
(e.g. TBT) contamination. Includes	OUT - Insufficient activity levels	OUT - Insufficient activity levels	OUT - Insufficient activity levels	OUT - Insufficient activity levels
those priority substances listed in	to pose risk of large scale	to pose risk of large scale	to pose risk of large scale	to pose risk of large scale
Annex II of Directive 2008/105/EC.	pollution event	pollution event	pollution event	pollution event

Pressure(s): No advice	Bird features & Scr	eening Justification	SI	SPA Supporting habitat(s) & Screening Justification			
on operations for traps so anchored nets/lines used instead.	Avocet	Little egret	Intertidal mixed sediments	Intertidal mud	Intertidal sand and muddy sand	Water column	
Above water noise	Sensitivity: S IN – Need to consider spatial scale/intensity of activity to determine likely magnitude of pressure	Sensitivity: S IN – Need to consider spatial scale/intensity of activity to determine likely magnitude of pressure					
Abrasion/disturbance of the substrate on the surface of the seabed			Sensitivity: S IN – Need to consider spatial scale/intensity of activity to determine likely magnitude of pressure	Sensitivity: S IN – Need to consider spatial scale/intensity of activity to determine likely magnitude of pressure	Sensitivity: S IN – Need to consider spatial scale/intensity of activity to determine likely magnitude of pressure		
Barrier to species movement	Sensitivity: S OUT – Insufficient activity levels to pose risk at level of concern	Sensitivity: S OUT – Insufficient activity levels to pose risk at level of concern				Sensitivity: S OUT – Insufficient activity levels to pose risk at level of concern	
Collision ABOVE water with static or moving objects not naturally found in the marine environment	Sensitivity: S OUT – Insufficient activity levels to pose risk of large scale pollution event	Sensitivity: S OUT – Insufficient activity levels to pose risk of large scale pollution event					
Genetic modification & translocation of indigenous species					Sensitivity: IE OUT – the fleet operates in local area only so risk considered extremely low	Sensitivity: S OUT – the fleet operates in local area only so risk considered extremely low	

Hydrocarbon & PAH	Sensitivity: IE	Sensitivity: IE	Sensitivity: NS	Sensitivity: NS	Sensitivity: NS	Sensitivity: S
contamination. Includes	OUT - Insufficient	OUT - Insufficient	OUT - Insufficient	OUT - Insufficient	OUT - Insufficient	OUT - Insufficient
those priority substances	activity levels to pose	activity levels to pose	activity levels to pose	activity levels to pose	activity levels to pose	activity levels to pose
listed in Annex II of	risk of large scale	risk of large scale	risk of large scale	risk of large scale	risk of large scale	risk of large scale
Directive 2008/105/EC.	pollution event	pollution event	pollution event	pollution event	pollution event	pollution event
	Sensitivity: S	Sensitivity: S				Sensitivity: S OUT -
Introduction of light	OUT - Insufficient	OUT – Insufficient				Insufficient activity
Introduction of light	activity levels to pose	activity levels to pose				levels to pose risk at
	risk at level of concern	risk at level of concern				level of concern
	Sensitivity: IE	Sensitivity: IE	Sensitivity: IE	Sensitivity: IE	Sensitivity: IE	Sensitivity: S
Introduction of other	OUT - Insufficient	OUT - Insufficient	OUT - Insufficient	OUT - Insufficient	OUT - Insufficient	OUT - Insufficient
substances (solid, liquid	activity levels to pose	activity levels to pose	activity levels to pose	activity levels to pose	activity levels to pose	activity levels to pose
or gas)	risk of large scale	risk of large scale	risk of large scale	risk of large scale	risk of large scale	risk of large scale
	pollution event	pollution event	pollution event	pollution event	pollution event	pollution event
	Sensitivity: NS	Sensitivity: NS	Sensitivity: S	Sensitivity: NS	Sensitivity: S	Sensitivity: S
Litra Lagrana and Art	OUT – Fleet operates	OUT – Fleet operates	OUT - Fleet operates			
Introduction or spread of	in local area only so	in local area only so	in local area only so	in local area only so	in local area only so	in local area only so
non-indigenous species	risk considered	risk considered	risk considered	risk considered	risk considered	risk considered
	extremely low	extremely low	extremely low	extremely low	extremely low	extremely low
	Sensitivity: IE	Sensitivity: IE	Sensitivity: IE	Sensitivity: IE	Sensitivity: IE	Sensitivity: IE
1200	OUT - Insufficient	OUT - Insufficient	OUT - Insufficient	OUT - Insufficient	OUT - Insufficient	OUT - Insufficient
Litter	activity levels to pose	activity levels to pose	activity levels to pose	activity levels to pose	activity levels to pose	activity levels to pose
	significant risk	significant risk	significant risk	significant risk	significant risk	significant risk
			Sensitivity: IE	Sensitivity: NS	Sensitivity: IE	Sensitivity: S
			OUT - Insufficient	OUT - Insufficient	OUT - Insufficient	OUT - Insufficient
Organic enrichment			activity levels to pose			
			risk of large scale			
			pollution event	pollution event	pollution event	pollution event
			Sensitivity: S	Sensitivity: S	Sensitivity: S	•
Penetration and/or			OUT – Penetration of	OUT – Penetration of	OUT – Penetration of	
disturbance of the			the substrate from	the substrate from	the substrate from	
substrate below the			anchoring occurs on	anchoring occurs on	anchoring occurs on	
surface of the seabed,			such an infrequent	such an infrequent	such an infrequent	
including abrasion			basis that the impact	basis that the impact	basis that the impact	
			would be minimal.	would be minimal.	would be minimal.	
	Samaitivitus S	Compitivity C	Sensitivity: S	Sensitivity: S	Sensitivity: S	Sensitivity: S
Demoval of non-toward	Sensitivity: S	Sensitivity: S	OUT - Pot selectivity			
Removal of non-target	OUT – Pot selectivity	OUT - Pot selectivity	results in very low			
species	results in very low	results in very low	incidental by-catch and	incidental by-catch and	incidental by-catch and	incidental by-catch and
	incidental by-catch	incidental by-catch	mortality	mortality	mortality	mortality

Synthetic compound contamination (incl. pesticides, antifoulants, pharmaceuticals). Includes those priority substances listed in Annex II of Directive 2008/105/EC.	Sensitivity: IE OUT - Insufficient activity levels to pose risk of large scale pollution event	Sensitivity: IE OUT - Insufficient activity levels to pose risk of large scale pollution event	Sensitivity: NS OUT - Insufficient activity levels to pose risk of large scale pollution event	Sensitivity: NS OUT - Insufficient activity levels to pose risk of large scale pollution event	Sensitivity: NS OUT - Insufficient activity levels to pose risk of large scale pollution event	Sensitivity: S OUT - Insufficient activity levels to pose risk of large scale pollution event
Transition elements & organo-metal (e.g. TBT) contamination. Includes those priority substances listed in Annex II of Directive 2008/105/EC.	Sensitivity: S OUT - Insufficient activity levels to pose risk of large scale pollution event	Sensitivity: S OUT - Insufficient activity levels to pose risk of large scale pollution event	Sensitivity: NS OUT - Insufficient activity levels to pose risk of large scale pollution event	Sensitivity: NS OUT - Insufficient activity levels to pose risk of large scale pollution event	Sensitivity: NS OUT - Insufficient activity levels to pose risk of large scale pollution event	Sensitivity: S OUT - Insufficient activity levels to pose risk of large scale pollution event
Underwater noise changes						Sensitivity: S IN – Need to consider spatial scale/intensity of activity to determine likely magnitude of pressure
Visual disturbance	Sensitivity: S IN - Need to consider spatial scale/intensity of activity to determine likely magnitude of pressure	Sensitivity: S IN - Need to consider spatial scale/intensity of activity to determine likely magnitude of pressure				Sensitivity: S IN - Need to consider spatial scale/intensity of activity to determine likely magnitude of pressure

Annex 7: Three Year Comprehensive Review of the Live Wrasse Fishery in Devon and Severn IFCA's District



Annex 8: Paper provided to D&S IFCA's Byelaw and Permitting Sub-Committee, addressing concerns raised in the 2020 consultation on Amendments to the Permit Conditions to Manage the Live Wrasse Pot Fishery

1. Introduction

This officer paper has been prepared for members of the Devon and Severn Inshore Fisheries and Conservation Authority's (D&S IFCA's) Byelaw and Permitting Sub-Committee (B&PSC) and for all stakeholders to examine via its publication on the D&S IFCA website.

The Formal Consultation – Amendments to the Permit Conditions to manage the Live Wrasse Pot Fishery consultation response has been set out in a separate report and provides the backdrop for the resolutions set out in this paper. The task for the B&PSC is to consider both documents prior to voting.

2. Overview

The proposals developed for the formal consultation were relatively simple with the main focus being a proposed change in the Potting Permit Conditions to add rock cook wrasse to an established list of species that (as set out in the Potting Permit Conditions) are prohibited for removal from a fishery within D&S IFCA's District.

The consultation response was low in terms of numbers, but significant regarding the general theme of the response. Although responses contained differing levels of detail and reasoning for the views taken, the general theme was that there is support for the proposals, but not support for the continuation of the Live Wrasse Pot Fishery.

It was clear from the response provided by Devon Wildlife Trust (DWT) that the Three-Year Comprehensive Review of the Live Wrasse in Devon and Severn IFCA's District Report had been studied in depth. The detailed response that was provided to D&S IFCA challenged different aspects of the evidence base used for decision making and the position taken by D&S IFCA to continue with the management of the Live Wrasse Pot Fishery.

3. Officers' Analysis

On receipt of Devon Wildlife Trust (DWT) response to the formal consultation, D&S IFCA officers have considered the points that have been raised and have set out information in this report to provide clarification on the specific points. In doing so, the officers' analysis also recognises the underlying concerns highlighted in other responses submitted during the formal consultation.

3.1 Precautionary Principle

DWT cites D&S IFCA's statement that it may "be difficult to identify unsustainable fishing practices underlying apparently stable CPUE patterns" due to a phenomena referred to as hyperstability, and DWT letter suggests that this uncertainty is indicative of a need for a moratorium on this fishery, on the basis of the Precautionary Principle. D&S IFCA refers to this hypothetical situation regarding hyperstability occurring in Plymouth Sound in recognition of the fact that there may be underlying

processes which are not possible to detect or measure; such processes occur in most fisheries and management scenarios but are not in themselves immediate cause for concern. D&S IFCA's report on the Three Year Comprehensive Review states that hyperstability appears to be unlikely due to relative consistency in the areas fished between years, with the added caveat that it is possible that the 1 km grid square resolution at which fishing effort is quantified may be too coarse to detect fine scale changes that may contribute to hyperstability. The report explains that there are also other drivers which may influence wrasse abundance (and therefore catch and/or landings per unit effort). D&S IFCA recognises that whilst it will never be possible to have perfect knowledge of the dynamics underlying this or any other fishery, D&S IFCA has collaborated with a PhD student at the University of Exeter who is undertaking fine scale analyses of the wrasse fisheries along the south coast of the UK. This researcher is independently investigating a range of relevant topics, from drivers of catch and landings per unit effort, to the population genetics of wrasse and their relative ecological niches. Findings from these studies may be directly relevant to the management measures used by D&S IFCA, and its permit-based management system remains adaptive and agile enough to respond to new evidence as and when it becomes available.

D&S IFCA relies on evidence-based decision making for marine management, which is underpinned by sound evidence, monitoring and evaluation. In pursuing this approach, D&S IFCA must seek to ensure that our decisions can be justified objectively and take account of all relevant environmental, social and economic matters. In reaching decisions based on the best available evidence, D&S IFCA must take a risk-based approach that allows for uncertainty and that is in line with sustainable development policy, including consistent application of the Precautionary Principle while seeking to balance its statutory duties as set out within the Marine and Coastal Access Act 2009. It is in this context that D&S IFCA has already introduced management measures and is proposing changes in management which are appropriate. A thorough literature review was undertaken, and the initial management measures introduced in 2017 were based on best evidence and practice from the literature. Some of these initial measures have now been amended through D&S IFCA's permit-based approach to the fishery, which allows for rapid changes to management measures have included changes to the minimum and maximum conservation reference sizes and the closed season.

3.2 Non-Compliance

D&S IFCA is aware of the repeated non-compliance associated particularly with Vessel 3, which DWT highlights as contributing 38% of landings in 2019. Enforcement action against the offending vessel took place in 2019. The vessel owner was prosecuted on three breaches of Live Wrasse permit conditions. These offences, which included not marking his fishing gear correctly and two instances of not having tags on his pots were heard in the Magistrates' court in August and September 2019 and fines of £2,532 were issued.

D&S IFCA Officers held a meeting with fishers and the salmon supply agent in March 2020 to reiterate the importance of submitting landings forms and allowing observers on board, in addition to providing the sales notes. At this meeting, and in a follow-up letter dated 7th April 2020, D&S IFCA advised that if fishers do not provide this documentation they will be in breach of Paragraph 17 of the Potting Permit Byelaw and made all fishers aware of their obligations to provide relevant data as requested and the implications of non-compliance, which would be investigated and could result in prosecution. DWT points out that Vessel 3 did not receive observer surveys due to the small size of the vessel. In 2019 D&S IFCA developed a method of observing this vessel and its catch using

our enforcement vessel. This will continue to allow observer surveys to be carried on this vessel in 2020, provided that sea state is reasonable. In addition, fishers have agreed to complete a subsample of the first 20 pots hauled on one day per week of fishing in order to complement the observer surveys and fishers' landings forms. These different data collection methods should increase the evidence provision of the IFCA and lead to greater compliance. However, DWT suggests alternative methods of monitoring vessels' activity and compliance, through IVMS or chest cameras. Whilst these are reasonable suggestions, they will not provide D&S IFCA accurate catch and landings data nor detail of size distributions of the different species.

3.3 Lack of Data

D&S IFCA Officers have managed a considerable monitoring effort for this fishery in the D&S IFCA's District, and have collected data which have, through robust statistical treatment, provided a more thorough understanding of the wrasse fishery in the District.

It remains a concern that Vessel 3 has a history of non-compliance regarding landings forms, and that this vessel has not been adequately monitoring via on-board surveys. It has been outlined above how this is to be addressed for 2020, and that failure to comply with the obligation to provide the requested data would be investigated and could result in prosecution.

DWT describes the discrepancies between the transport data provided to the MMO and the data provided via landings forms to D&S IFCA. D&S IFCA highlights this in the report, and the fact that there are several sources of this variability: i) the transport data provided to the MMO include those wrasse caught and landed from the Cornwall IFCA side of Plymouth Sound (these data are not included in landings forms provided to D&S IFCA), ii) the sales information from the MMO only provides data to October 2019, whereas fishers were fishing and providing landings forms until early December, iii) the landings data do not include data from Vessel 3.

The Three-Year Comprehensive Review does not include data from CIFCA's District because (i) D&S IFCA's management can apply only to the D&S IFCA's District and (ii) the data available to D&S IFCA from CIFCA's District are variable between years and may therefore provide spurious inter-annual comparisons. Therefore, whilst D&S IFCA is supportive of an ecosystem-based approach to monitoring and management, it was determined that the Three-Year Review would be of most use to the Authority if it contained the most robust data and comparisons that were available for the D&S IFCA's District.

The coverage of observer surveys reduced in 2019 due to an issue with D&S IFCA's insurance. This meant that no onboard observer surveys could be conducted at the start of the year prior to the closed season. However, surveys commenced after the 15th July 2019 when the fishery re-opened. Two surveys a week are rostered for this specific fishery, but this is subject to officer availability, weather and vessel availability. The D&S IFCA's Environment Team that carry out the on-board observer surveys consists of two full-time and two part-time officers, who also have substantial commitments to additional survey work during the same time of year, including multiple intertidal shellfish surveys, as well as many other workstreams, which are detailed in the D&S IFCA's Annual Plan. Limited resource was recognised by the B&PSC in February 2020 and although continuation of the on-board survey program was recommended, it would be done so having regard to the resources available.

3.4 Returns Mortality and Related Effectiveness of CRS

While D&S IFCA acknowledges that the mortality of fish caught and returned to the sea is unknown, D&S IFCA states in the report that "it appears unlikely that simple catch and release would be associated with high mortality". This inference is based on the best available evidence – the transport documents indicate that, of the 18,120 wrasse supplied in 2019, 108 were dead on arrival. This indicates a survival rate of 99.4% between holding pens and their final destination in Scotland after a long road journey and is based on a sample size larger than any study of catch and release mortality of which D&S IFCA is aware. In addition, anecdotal reports suggest low mortality of fish retained in holding pens between capture and transport. Fishers in the District are aware of the potential for the process of fishing to induce barotrauma if fish are brought up from depth too quickly and undertake their pot hauling in such a way to avoid this.

DWT suggests that grid cells O15 and O16 should be closed to protect rock cook. However, it is important to note that catch composition per grid square has varied substantially over the last three years, as can be seen in Figures 25, 29 and 30 in the report. This highlights a degree of uncertainty in the relative space use of specific species, which would undermine the specification of closed areas on this basis. In addition, D&S IFCA must seek to be proportionate in the management response, and take into account all environmental, social and economic impacts. These include, for example, the landings and income of vessels 2 and 6, which focus a large proportion of their effort in, and likely achieve a high proportion of their income from, these areas. Under D&S IFCA's proposed change in management to prohibit the removal of rock cook from the fishery this will negate the need to close grid cells to protect rock cook.

Whilst the Three-Year Comprehensive Review report drafted some recommendations for future management, it is not always possible for these to be implemented. For example, it is unlikely to be possible to encourage a short period of retention of non-landable fish on-board the vessel to allow for recovery of swim bladder function in affected fish, prior to returning them to the sea. This activity would be in contravention of the current byelaw conditions which prohibit retention of fish of certain size classes or species. A contradictory code of conduct would make the byelaw conditions impossible to adequately enforce.

The Potting Permit Conditions are structured in such a way to enable effective enforcement action. The provision that requires the immediate return of prohibited species that cannot be removed from a fishery provides the required clarity for both fishers and enforcement officers. Attempts to amend permit wording to allow short term retention on board, rather than immediate return, would be challenging, if not impossible to achieve without introducing significant weaknesses to control measures. Inspections at sea and their effectiveness would be compromised if prohibited species were able to be retained on board for short but non-defined periods before controlled release. A landing prohibition cannot be applied for rock cook wrasse as vessels fish in both D&S IFCA's and Cornwall IFCA's Districts, where control measures are different. Vessels engaged in potting for live wrasse, in both Districts, can and do land their catch in Plymouth.

3.5 Reduction in Fishing Effort

The large reduction on overall fishing effort from 2017 to 2019 in the D&S IFCA's District has been caused by a combination of mechanical issues with vessels, individual's circumstances (fishers not fishing as much for personal reasons), fishers targeting CIFCA's waters within Plymouth Sound during the D&S IFCA's closed season, and remaining there once D&S IFCA's waters reopened. Fishing effort is also affected by the weather conditions within Plymouth Sound. During 2019 a

prolonged period of high winds resulted in damaged pots and fishers not fishing within Plymouth Sound. These poor weather conditions also reduced the number of observer surveys that could be conducted during this time.

In addition, the closed season to protect spawning individuals was amended after the second year of the fishery. In 2017 the closed season was from 1st April to 30th June. In 2019 this was amended to 1st May to 15th July, resulting in a shorter season over the summer months, during which weather conditions tend to be more conducive to fishing. This shorter fishing season over the summer may have also contributed to the reduction in LPUE as previous studies (Darwall *et al.* 1992, Gjøsæter 2002) have shown catch to be positively correlated to water temperature.

DWT also raises a concern that the number of days fished, and the number of pots hauled do not decrease in the same proportions between years. This is likely to be simply due to changing fishing patterns in terms of the number of pots fished per day between years. DWT also state that a reduction of 54% in potting effort combined with a 62% fall in landings over the same period (2017 – 2019) should be a cause for concern. However, as highlighted above, the change in potting effort refers only to D&S IFCA's District, while the overall landings data from the MMO refers to the landings from both D&S IFCA's District and CIFCA's District. Therefore, the two figures are not suitable for the comparison that are made in DWT's response. In contrast, within the Three-Year Comprehensive Review report, analysis of LPUE and CPUE over this period (2017 – 2019) for D&S IFCA's District concluded no significant change in either LPUE or CPUE over this period for the fishery as a whole. As highlighted by DWT, the figures do not include data for Vessel 3, however this will be rectified for 2020 by the return of landings data and collection of observer data (or by increasing punitive action for this vessel).

3.6 Spawning/ Closed Season

In their response, DWT questions the spawning times of corkwing. Unfortunately, D&S IFCA's Officer had not clarified in the report that the corkwing reported as spawning were showing signs of blue around the anal fin (between July and October), but showed no evidence of milt or eggs. This blue colouration is a somewhat subjective measure of this species being near to spawning season and is unlikely to be entirely reliable on its own. As reported in the Three-Year Comprehensive Review, a small number of corkwing were observed spawning in 2017 – these individuals showed evidence of milt or eggs. In 2017, approximately 80 additional individuals were showing blue colouration around the anal fin. In 2018, D&S IFCA undertook additional fishery-independent surveys during the closed season, which included collection of spawning data. This allowed collection of data during May and June, which is normally not possible. All corkwing that showed evidence of milt or eggs in 2018 did so during May and June, with the only tangential evidence of spawning outside of this time coming from blue colouration. Previous studies have also indicated that the spawning period for Corkwing is from May to mid-June (Halvorsen *et al.*, 2016, Matland 2015, Skiftesvik *et al.*, 2015).

In terms of Ballan wrasse, few have been observed to be spawning during the on-board observer surveys over the last three years. D&S IFCA is aware of some research CEFAS has been involved in looking at the spawning period of ballan wrasse in the Dorset area. Early indications from this research would suggest that ballan spawn as early as April but this is yet to be confirmed. D&S IFCA has requested a report from CEFAS on several occasions but this has not been forth coming. Should there be evidence to suggest that a substantial proportion of ballan wrasse spawn in April in the

D&S IFCA's District then amendments to the closed season will be discussed by D&S IFCA's Byelaw and Permitting Sub-Committee.

3.7 Voluntary Closed Areas

Fishers have complied well with the voluntary closed areas, with the exception in 2019. However, these fishers were informed of their non-compliance and strings were then moved accordingly. Given the general compliance of the voluntary closed areas it would undermine the fishers to make the closed areas mandatory. Having voluntary closed areas allows D&S IFCA to involve the stakeholders resulting in a valued co-management approach that is thought to improve compliance over entirely top-down imposition of management measures. Several studies (Costanza et al., 1998, Rodwell et al., 2014, Ostrom, 1990), suggest that this type of management of inshore fisheries management leads to a sustainable fishery and helps promote a shift in the incentive structure from defensive to proactive (Arlinghaus *et al.*, 2019).

Following DWT's letter, which pointed out strings in grid cell M12 near to seagrass, D&S IFCA's Officers have plotted these using GIS. The resultant chart can be seen in Figure 1 below, which shows that the strings (red) were not over the known distribution of the seagrass (green), as provided by Natural England:

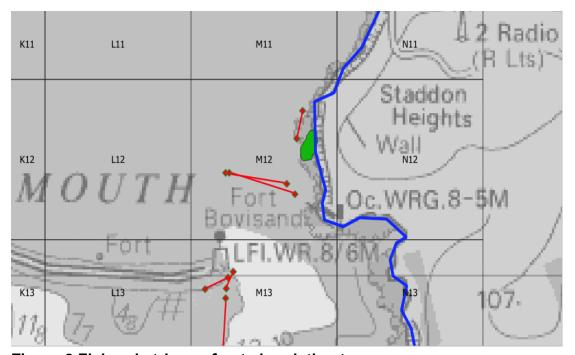


Figure 2 Fishers' strings of pots in relation to seagrass

In addition, as part of monitoring recommended by Natural England in its formal advice relating to the HRA carried out by D&S IFCA on the possible interaction of potting on seagrass, D&S IFCA has been conducting patrols to monitor this potential gear: feature interaction, and our report is available online at https://www.devonandsevernifca.gov.uk/Resource-library/H-Environment-and-Research under the section "European Marine Sites > Plymouth Sound and Estuaries EMS > Monitoring of Potting on Seagrass". This report is specific to the patrols undertaken and does not include the GIS locations of potting in the wrasse fishery.

3.8 Falling Populations

DWT raises concern regarding population declines. The direct comparisons that DWT quote in this section of its response (e.g. catch of > 800 goldsinny in 2017 vs > 500 in 2019) are not corrected for fishing effort. D&S IFCA acknowledges in the report that overall effort declined substantially over the 2017 – 2019 period. It is therefore inappropriate to draw the interannual comparisons that DWT has made and incorrect to state, as it does, that the "effort should not be relevant". In these analyses, it is always relevant to consider effort: it is not possible to begin to understand trends in catches and landings without acknowledging the effect that variation in effort has on these figures. The patterns DWT suggests for other species, including the "plateauing" of corkwing and a decline in ballan wrasse (and a later reference e.g. to a 37% decline in goldsinny catch), are similarly skewed by not considering effort. This is why the results that D&S IFCA presents throughout the Three-Year Comprehensive Review report are based on fish caught and/ or landed per unit effort. Using this unbiased approach D&S IFCA has shown that, over the fishery as a whole, landings per unit effort and catch per unit effort have remained stable over the 2017–2019 period, indicating that the fishery as a whole is not overexploited and that the current management measures are an effective way to manage the fishery. While the same is largely true on a species-by-species basis, these measures have declined for rock cook. It is on this basis that D&S IFCA has suggested the prohibition on the removal of rock cook from the fishery, which DWT has indicated its support for in its response.

3.9 Habitat Regulation Assessment (HRA)

With reference to the points DWT makes regarding the HRA and Natural England's formal advice as detailed in their letter dated 21st February 2018, Natural England has stated that: 'It is our understanding that an assumption has been made within the assessment that as long as wrasse stocks are maintained within the SAC, then whatever ecological function they do perform will continue to be carried out. Doing this will ensure important attributes such as species composition of the SAC reef communities (and therefore the Conservation Objectives of the site) will be maintained. The assumption that maintaining wrasse stocks within the SAC is important, despite the current lack of evidence base that wrasse are essential to maintaining a healthy reef ecosystem, appears to be a suitably precautionary approach to take when managing this fishery.' The results of the survey work and the comprehensive review show that analysis of landings and catch per unit effort (LPUE and CPUE) over this period (2017 – 2019), as a whole for D&S IFCA's District, concluded no significant change in either LPUE or CPUE.

Where there have been concerns highlighted through the analysis of data, D&S IFCA has implemented changes to the management measures through the Potting Permit conditions, for example, changing the slot size for corkwing and the recommendation for the prohibition of the removal of rock cook from the fishery in 2020. The use of this adaptive management mechanism has been highlighted in Natural England's advice where they suggest the close monitoring of LPUE and CPUE and size distribution should inform management decisions and would be an essential part of managing the fishery to avoid adverse impact. Natural England also supports the continued annual review of the fishery using all year's data, which would give confidence that management changes should be introduced should there be any indication in the current level of exploitation not being sustainable.

D&S IFCA agrees with DWT's point that having a fully monitored fishery is essential in meeting Natural England's recommendations and D&S IFCA has implemented measures to ensure that

continues. Natural England has been involved and supported the changes in management measures introduced to date, which have been highlighted through the data analysis undertaken each year and detailed in the 'Three Year Comprehensive Review of the Live Wrasse Fishery' report. DWT suggests that NE reviews the HRA, however the process for reviewing the HRA lies with D&S IFCA. Five HRAs, on the interaction of fish traps on features of the Plymouth Sound and Estuaries SAC, were completed in January 2018 and sent to NE for their formal advice. As this was over two years ago and a Comprehensive review of the fishery has taken place, with changes in management of the fishery implemented over time, it may now be an appropriate time for D&S IFCA Officers to revisit the HRAs, review them and request revised formal advice from Natural England. If the Authority decide that it is appropriate to revisit the HRAs to determine if they are still valid after the Three-Year Review, then officers can undertake this task and request advice from NE prior to reopening of the fishery.